

#### GEOGRAPHY

Paper 2 INSERT 2217/22 May/June 2013

2 hours 15 minutes

### **READ THESE INSTRUCTIONS FIRST**

This Insert contains Photograph A for Question 5, Figs 7, 8, 9, 10 and 12 and Table 3 for Question 7 and Photographs B and C, Fig. 14 and Tables 6 and 7 for Question 8.


The Insert is **not** required by the Examiner.

This document consists of 9 printed pages and 3 blank pages.



# Photograph A for Question 5

2



## Fig. 7 for Question 7

## Daily rainfall in October 2000

		Rainfall (mm)	
Tatal Cantambar		. ,	
Total September		141.0	
October			
	1st	8.9	
	2nd	0.0	
	3rd 4th	0.0	
		0.8	
	5th	0.0	
	6th	0.0	
	7th	13.0	
	8th	0.0	
	9th	41.6	
	10th	20.4	
	11th	106.4	
	12th	22.3	
	13th	0.0	
	14th	0.0	
	15th	3.1	
	16th	19.0	
		000.0	
Total October		369.0	

## Fig. 8 for Question 7

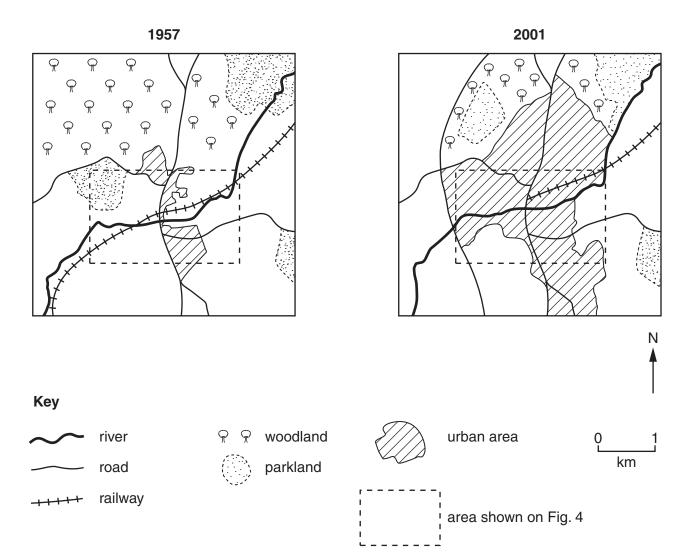
## Diary of the river flood

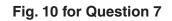
Day 1	It started to rain heavily about midday and rained until evening. The river level started to rise.
Day 2	The rain was less continuous but there were two very heavy showers. The river level went down but didn't return to its normal level.
Day 3	It started to rain heavily again in the afternoon and this continued all evening and through the night. The river level rose again and the rate of increase became more rapid.
Day 4	The rainfall continued through the night and the morning. It finally stopped raining about midday. The river overflowed onto the floodplain during the night and continued to flood the land even when the rain stopped.

# Fig. 9 for Question 7

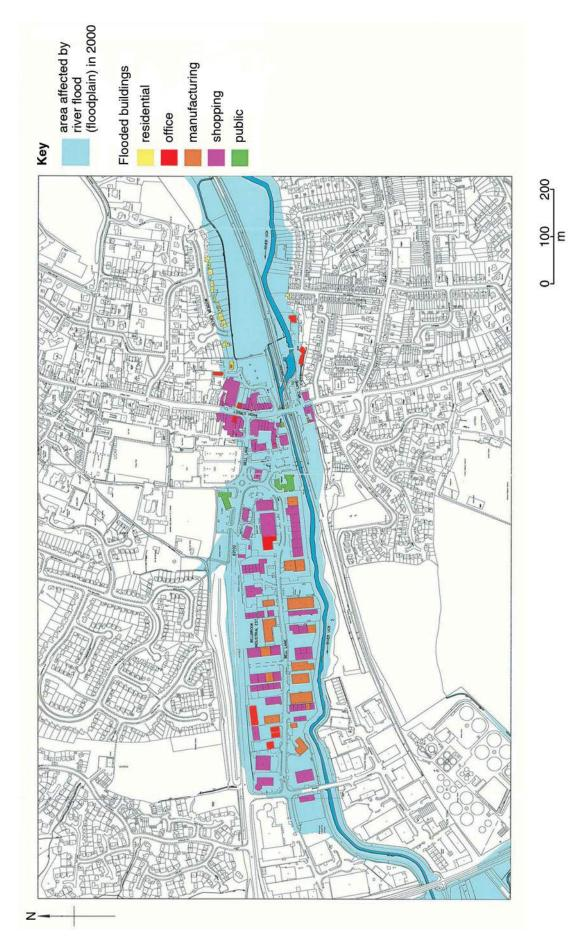
4

### Changes in the area





5



### Table 3 for Question 7

## Uses of buildings on the floodplain in 2000 which were affected by flooding

Building use	Percentage of buildings	Number of buildings	
Shopping	55	73	
Residential	15	20	
Office	14	19	
Manufacturing	12	16	
Public	4	5	
Total	100	133	

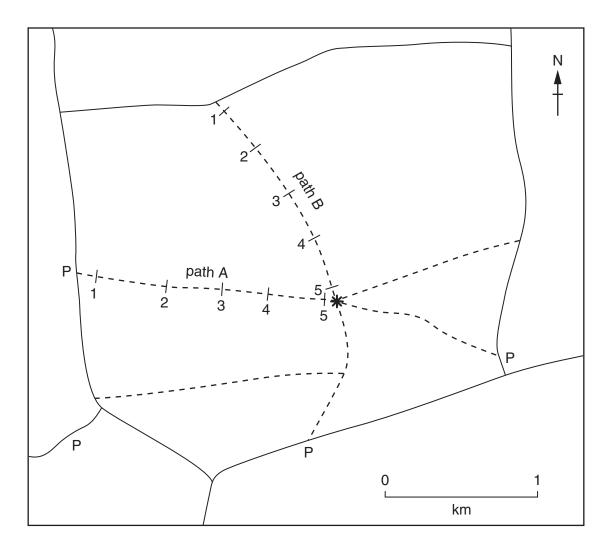
## Fig. 12 for Question 7

## **Business questionnaire**

We are investigating the effects of river flooding in October 2000 as part of our Geography coursework. Please will you answer the following questions?				
1. Were you given any warning that the river might flood	your business?			
Yes	No			
2. How was your business affected by river flooding in C You may choose more than one response by ticking the				
Loss of customers				
Temporary closure of the building and re-loca	ation			
Expense of repairing the building				
Destruction of stock and equipment				
Increased cost of insurance				
Thank you for your time.				

# Fig. 14 for Question 8

# Location of fieldwork sites



Key

- ✤ hilltop and tower
- --- path
- ---- road
  - P car park
  - $\sum_{i=1}^{n} 1$  sampling site

### Photograph B for Question 8

8

### **The Tower**



### Table 6 for Question 8

# **Results of pedestrian count**

Day: Wednesday Time: 10.00 –10.10 Weather: Misty, cloudy, rain showers Other information: Tower is closed

Path A: from the car park to the tower			
Site	Number of people		
Car park			
1	6		
2	6		
3	9		
4	7		
5	12		
Tower			

Path B: from the road to the tower			
Site	Number of people		
Road			
1	2		
2	3		
3	2		
4	4		
5	8		
Tower			


Day: Sunday Time: 10.00 – 10.10 Weather: Sunny, warm, dry Other information: Tower is open

Path A: from the car park to the tower				
Site	Number of people			
Car park				
1	45			
2	38			
3	36			
4	36			
5	50			
Tower				

Path B: from the road to the tower				
Site	Number of people			
Road				
1	16			
2	14			
3	13			
4	12			
5	27			
Tower				

2217/22/INSERT/M/J/13

## Photograph C for Question 8



### Table 7 for Question 8

## Vegetation cover and bare soil

## Path A: from the car park to the tower

Site	1	2	3	4	5
Vegetation cover (%)	14	22	10	23	0
Bare soil (%)	86	78	90	77	100

### Path B: from the road to the tower

Site	1	2	3	4	5
Vegetation cover (%)	70	62	55	44	10
Bare soil (%)	30	38	45	56	90

## **BLANK PAGE**

## **BLANK PAGE**

#### **BLANK PAGE**

Permission to reproduce items where third-party owned material protected by copyright is included has been sought and cleared where possible. Every reasonable effort has been made by the publisher (UCLES) to trace copyright holders, but if any items requiring clearance have unwittingly been included, the publisher will be pleased to make amends at the earliest possible opportunity.

University of Cambridge International Examinations is part of the Cambridge Assessment Group. Cambridge Assessment is the brand name of University of Cambridge Local Examinations Syndicate (UCLES), which is itself a department of the University of Cambridge.

© UCLES 2013